#### **DRAFT**

## **April 2016 Event Analysis**





**April 26, 2016** 



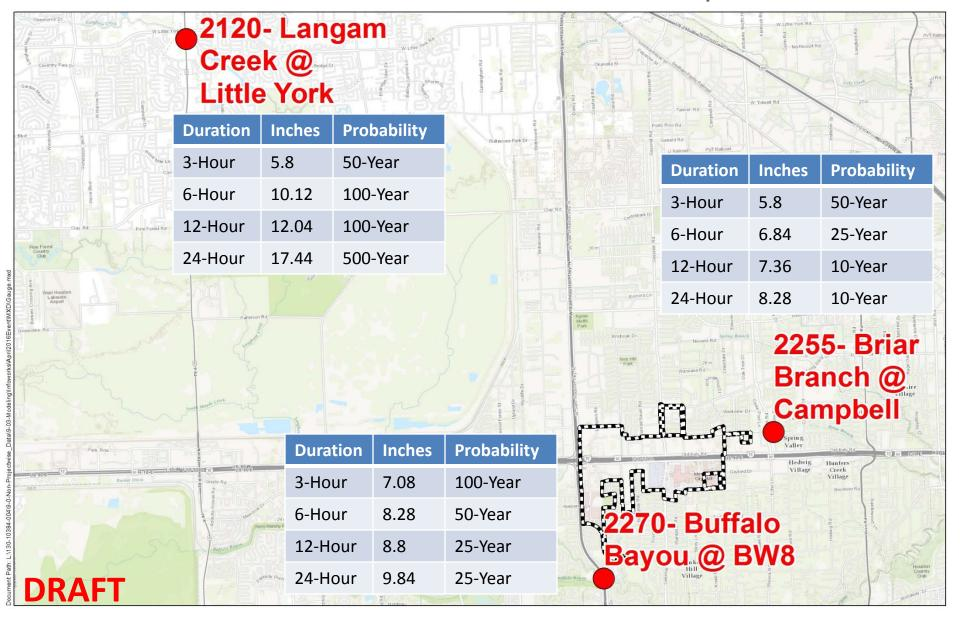
- April 19, 2016 Event
- Event Comparison
  - **2**009, 2015, 2016
- Flooding Survey
- Questions





### Magnitude of the Event

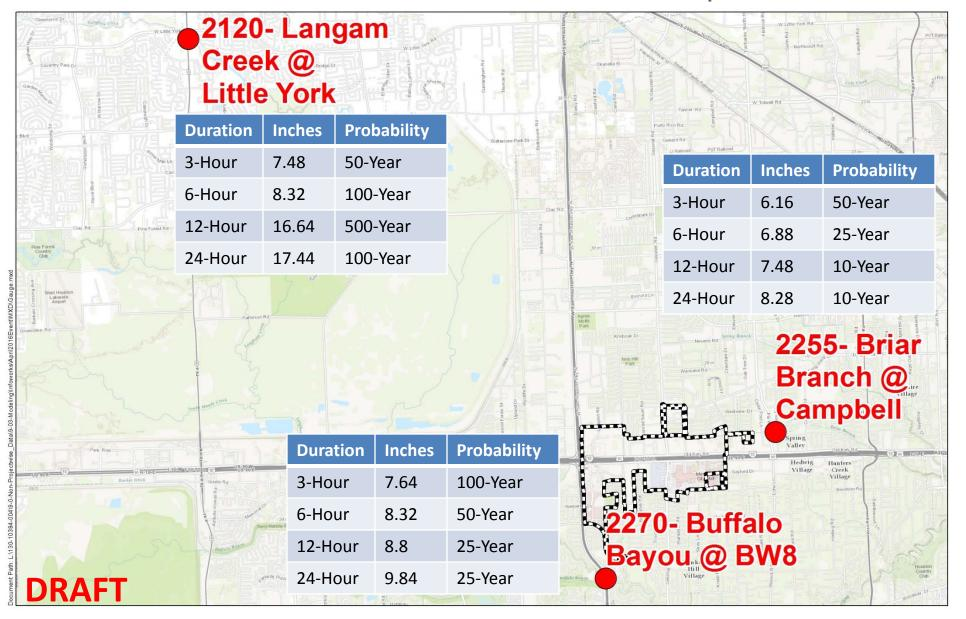
#### April 2016 Event





#### Magnitude of the Event

#### April 2016 Event





#### Return Period and Probability

#### **DRAFT**

Region 2Brays, Buffalo, Greens, Hunting, Luce, West Fork San Jacinto, and White Oak												
Period	5-min	15-min	30-min	1-hour	2-hour	3-hour	6-hour	12-hour	1-day	2-day	4-day	
2-year	0.7	1.1	1.5	2.0	2.3	2.6	3.1	3.7	4.4	5.0	5.8	
5-year	0.8	1.4	1.8	2.5	3.1	3.5	4.3	5.1	6.2	7.1	8.1	
10-year	0.9	1.5	2.1	2.9	3.6	4.1	5.1	6.2	7.6	8.6	9.8	
25-year	1.0	1.7	2.4	3.4	4.3	5.0	6.4	7.8	9.6	10.8	12.1	
50-year	1.1	1.9	2.7	3.8	5.0	5.8	7.6	9.2	11.3	12.5	14.0	
100-year	1.2	2.1	3.0	4.3	5.7	6.7	8.9	10.8	13.2	14.5	15.9	
500-year	1.4	2.6	3.8	5.5	7.6	9.2	12.8	15.5	18.9	20.0	21.1	

April 2016										
Gauge	5-min	15-min	30-min	1-hour	3-hour	6-hour	12-hour	24-hour		
2255 - Briar Branch at Campbell	0.72	1.52	2.84	4.08	6.16	6.88	7.48	8.28		
2270 - Buffalo Bayou at BW8	0.8	1.74	2.92	4.44	7.64	8.32	8.8	9.84		
2120 - Langham at W. Little York	0.72	1.64	2.52	4.24	7.48	8.32	16.64	17.44		




W140-01 Basin at 7:45 am





Beltway 8 & I-10 at 8:20 am





Lumpkin Road between Westview Drive and I-10 at 8:40 am





Lumpkin Basin at 8:50 am





Lumpkin-New inlets on Spillers Ln at 9:00





Gessner Rd near Westview at 9:20 am





Town & Country Bvld near I-10 at 10:00am





Memorial Drive near Somerset Place at 11:30am



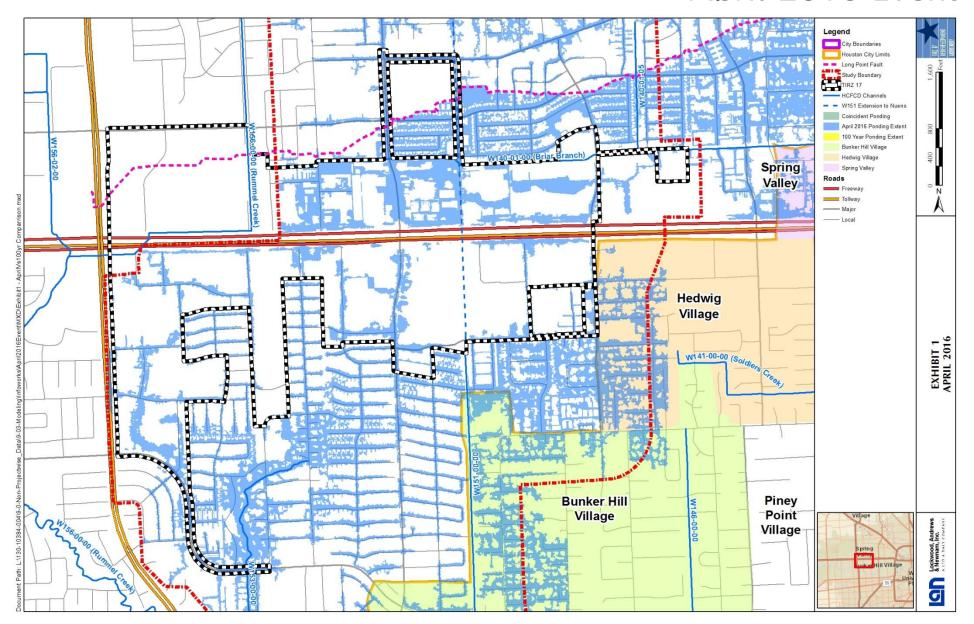




#### Simulated Inundation

#### **DRAFT**

#### April 2016 Event





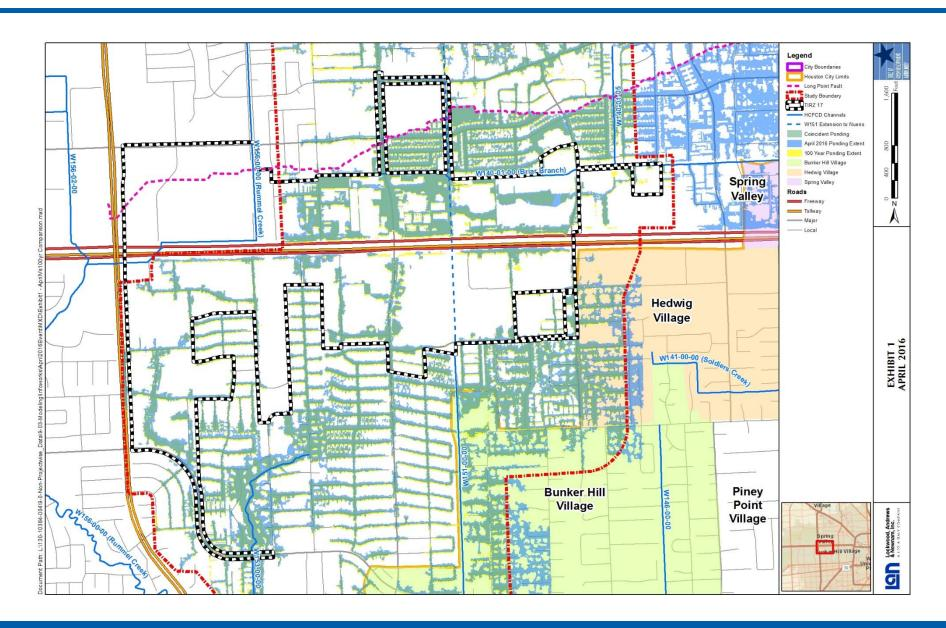
#### **DRAFT**

April 2016										
Gauge	5-min	15-min	30-min	1-hour	3-hour	6-hour	12-hour	24-hour		
2255 - Briar Branch at Campbell	0.72	1.52	2.84	4.08	6.16	6.88	7.48	8.28		
2270 - Buffalo Bayou at BW8	0.8	1.74	2.92	4.44	7.64	8.32	8.8	9.84		
2120 - Langham at W. Little York	0.72	1.64	2.52	4.24	7.48	8.32	16.64	17.44		

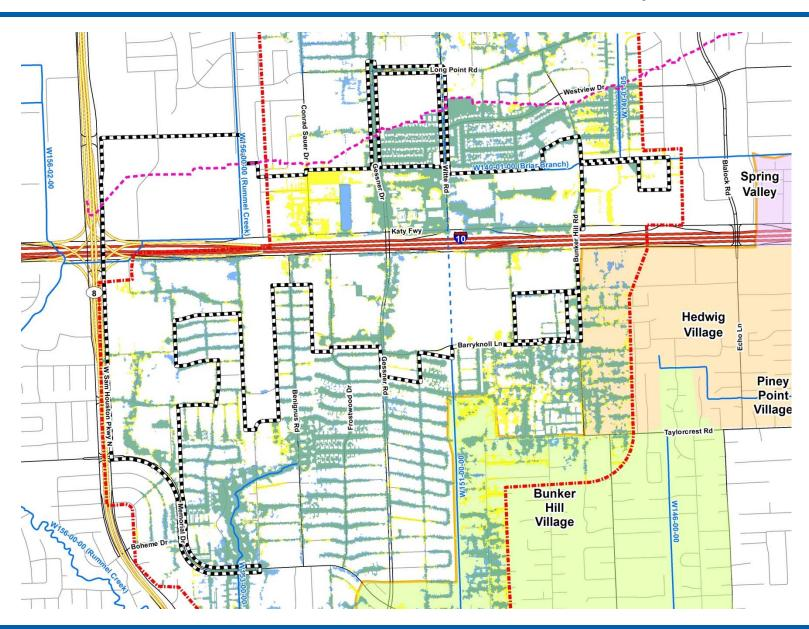
May 2015										
Gauge	5-min	15-min	30-min	1-hour	3-hour	6-hour	12-hour	24-hour		
2255 - Briar Branch										
at Campbell	0.6	1.2	2.0	3.8	6.4	7.8	7.8	9.0		
2270 - Buffalo Bayou										
at BW8	0.6	1.4	2.4	4.3		10.1	10.2	11.5		
2120 - Langham at										
W. Little York	0.5	1.4	2.2	3.9	6.9	8.6	8.8	10.0		

April 2009										
Gauge	5-min	15-min	30-min	1-hour	3-hour	6-hour	12-hour	24-hour		
2255 - Briar Branch at Campbell	0.0	0.1	1.1	3.2	5.0	5.0	7.7	8.2		
2270 - Buffalo Bayou at BW8	0.0	0.5	2.0	4.04	7.0	7.2	9.0	9.5		
2120 - Langham at W. Little York										



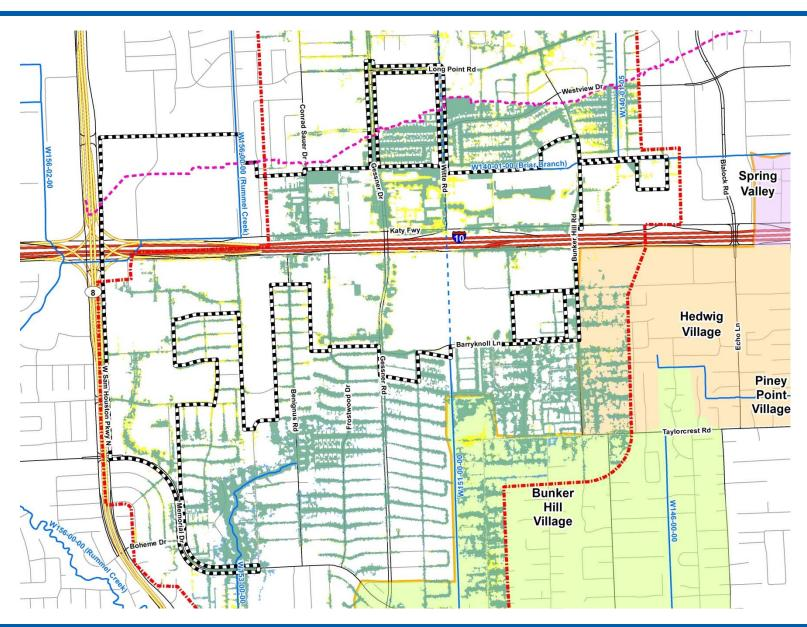









# Flooding Extents – May '15 vs 100yr DRAFT April 2016 Event





- Hard Copy Survey
- Online Survey
  - Link on TIRZ Website <u>WWW.HoustonTIRZ17.org</u>





# QUESTIONS

